





Today's Agenda

1. Phase 2 Update

Engagement Summary and Policy Review Underway

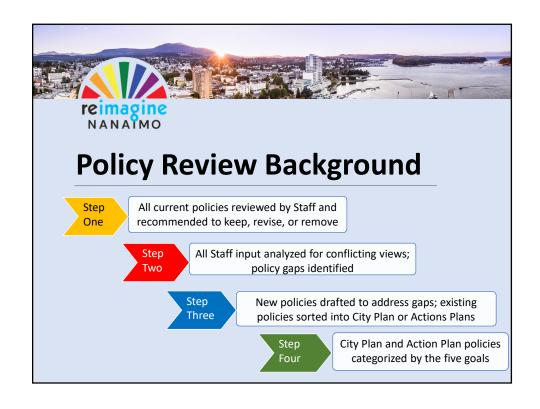
2. Action Plan Overview

Strategies and Concepts in Development

3. Next Steps and Timeline

Key dates and activities









Phase 2 = 2,220 Participants!

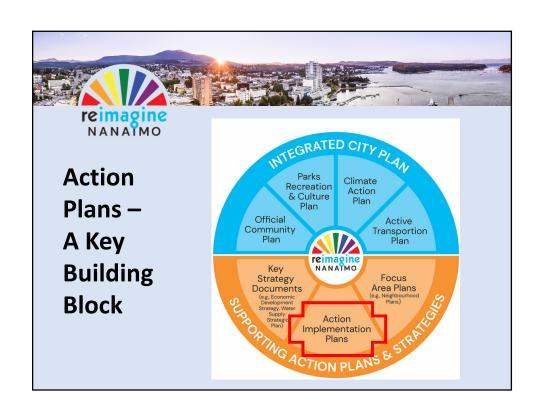
Foundations

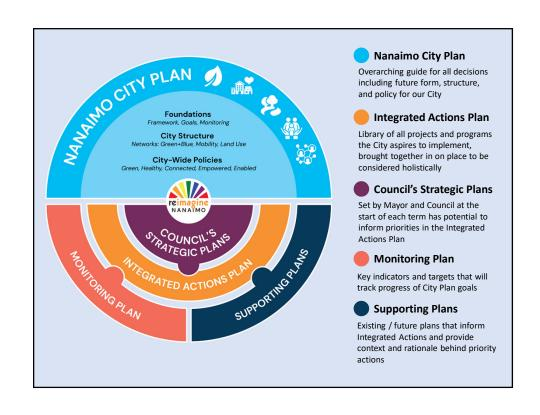
- Online Foundations Feedback Form = 476 participants Foundations Self-Guided Workshop = 4 participants

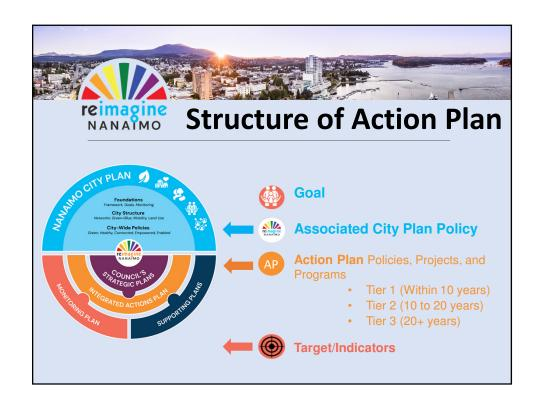
Scenarios

- Online Scenarios Survey = 1537 participants
- Scenarios Self-Guided Workbook = 7 participants
- General Public Scenarios Workshops = 94 participants
- Representative Group Workshops = 20 participants
- Other workshops (VIU, Development Community, etc.) = 82 participants













NANAÎMO



Action Plan Project Examples:

- Continue to work with BC Parks and Snuneymuxw First
 Nation to provide physical access and interpretive
 information to Saysutshun via Sway-a-Lana/Maffeo Sutton
 Park and the waterfront walkway.
- Secure a legal trail right-of-way to Joan Point Park.



Target: Increase the length of waterfront with public access and the number of publicly accessible waterfront features (note: TBD if there will be a more specific target).



Topic: Climate Change/Government



Goal: A Green Nanaimo



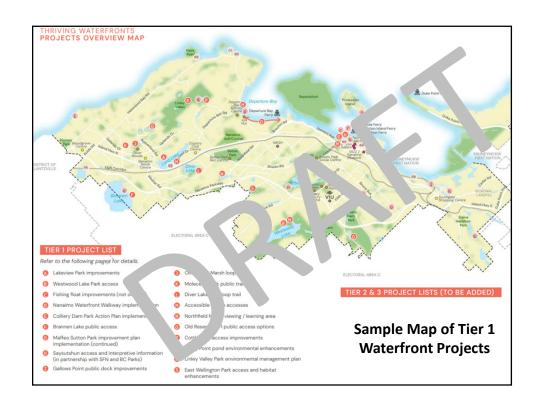
City Plan Policy: Improve the City's agility in responding and recovering from climate-related hazard events



AP

Action Plan Project Examples:

- Incorporate climate change resilience into the review and development of asset management plans
- Ensure contingency reserves that contain an allowance for recovery from climate-related events









Next Steps

- Engagement Input Analysis and Summary
 – ongoing and expected late October
- Draft Policy Review, Gap Analysis, New Draft Policy Development (Committee Workshops and Staff review)
- Recommended Land Use Scenario Confirmation
- Drafting of Integrated City Plan and Action/Implementation Plans

