





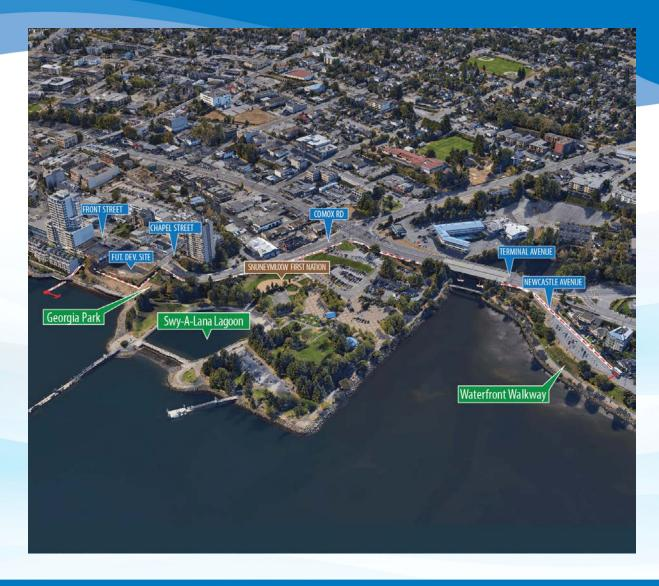








# Study Area





#### Maffeo Sutton Park Overview






- Snuneymuxw First Nations territory
- Millstone River Village
- 2 archaeological sites in park
- Over 300 archaeological artifacts found in previous work



#### Maffeo Sutton Park Overview



1960s




# **Plan Overview**





# Spirit Square









- 63 tent tie-downs
- Potable water at street tree grates
- Drop down bollards
- 15 and 30 amp power at street tree grates
- A "shoreline" paving feature
- Custom catch basin covers
- A public art gallery wall
- A sani dump for vendors



#### **Community Engagement**





- 2 surveys
- 5 input sessions or open houses
- Participatory idea flags
- Stakeholder interviews (14 community groups)





# **Key Findings**





- Trail Connections and Expansion
- Washrooms and Amenity Building
- Swy-a-Lana Lagoon
- Docks and Access to the Water
- Playground and Youth Facilities
- Performance and Event Space
- Public Art
- Parking
- Newcastle (Saysutchun)



#### Master Plan Concept: Vision

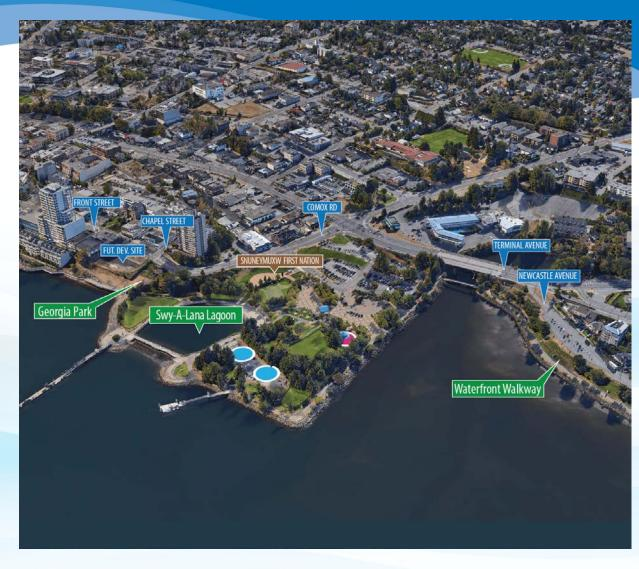
Maffeo Sutton Park is a dynamic city-wide and regional destination for recreation, waterfront access and special events. It is Nanaimo's premier waterfront park and will continue to provide high quality park facilities and trails, act as a downtown and waterfront gateway, and host events and community gatherings, for years to come.



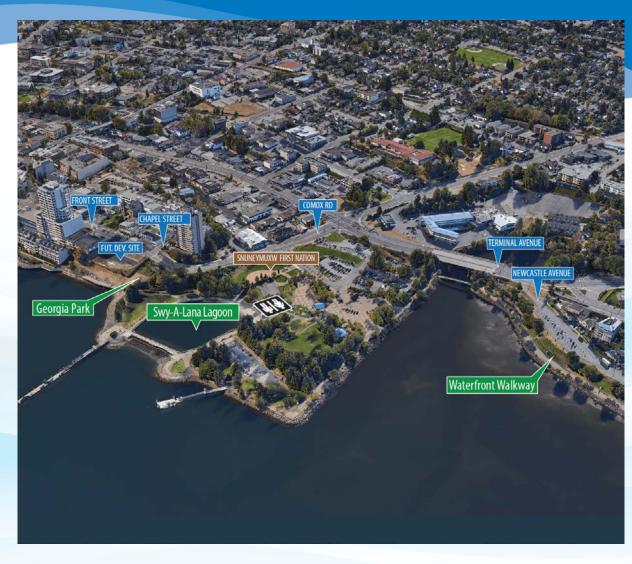


22 Potential habitiat Island



























# Plan Implementation



Capital planning Partnerships




Flexibility

Phasing



#### Plan Implementation: Short Term





# Plan Implementation: Long Term







# In Conclusion

